Leg 1— Independence Mine

DISTANCE: 1.70

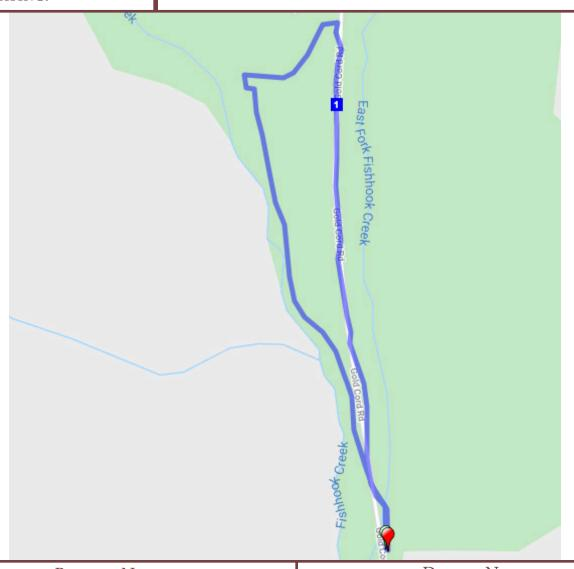
EXCHANGE NOTES:

ELEVATION:

+400

No need to leave, runner comes right back to the start line to hand off to #2. Enjoy the sunrise!

RATING: Moderate



RUNNER NOTES

Short but fairly steep run up to the mine camp and back. Uphill is on skree trail for 0.8 mile, downhill back on the road.

Leg 2— Hatcher Pass

DISTANCE:

3.59

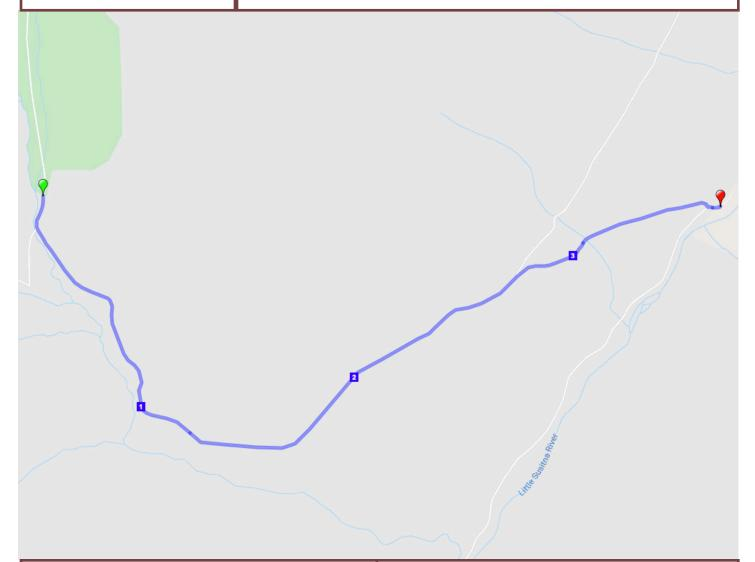
EXCHANGE NOTES:

ELEVATION:

-1211.2

Gold Mint Trailhead.

RATING:



RUNNER NOTES

The great descent! Take it easy on those quads while you take in the incredible view of the Valley to the south. Runners should stay on the left side of the road for the entire leg - do not cross lanes in curvy sections.

Driver Notes

Be aware of runners coming in and out of parking lot entrance at Gold Mint Trailhead. Remember that all pull-offs on our course are still 100% open to the public.

Leg 3— Little Susitna

DISTANCE: 7.35

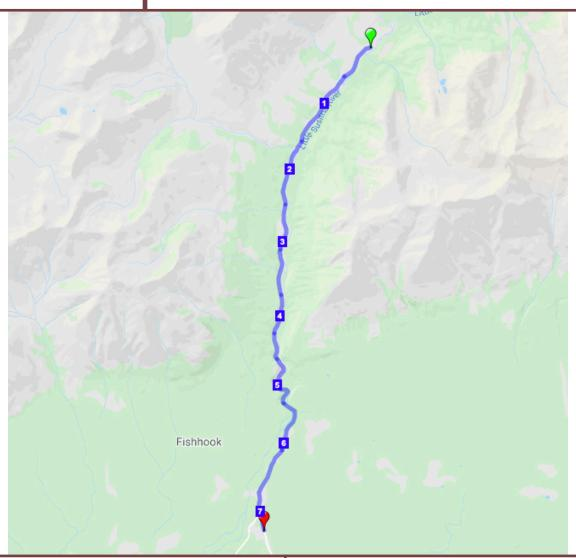
EXCHANGE NOTES:

ELEVATION:

-1120.9

Turner's Corner, 8238 Turner Rd, Palmer, AK 99645.

RATING:



Runner Notes

Long descent down the Little Su Canyon and out into Fishhook. Runner is on left shoulder for entire leg.

Driver Notes

There are lots of pulloffs to cheer on your runner. Be sure to park appropriately and use caution when crossing road.

Leg 4— Fishhook Road

DISTANCE: 4.15 **EXCHANGE NOTES:** ELEVATION: -307.3 Valley Country Store, 4715 N Trunk Rd, Palmer, AK 99645 RATING: Farm Loop Musk Ox Farm C Runner Notes **Driver Notes** Continue on left shoulder of Palmer-Fishhook Rd. Mile 4.1 - Right and Cross onto Trunk Rd pathway. Runner is on left shoulder (northbound lane) of Palmer-Fishhook Rd.

Leg 5— Finger Lakes

DISTANCE: 4.15

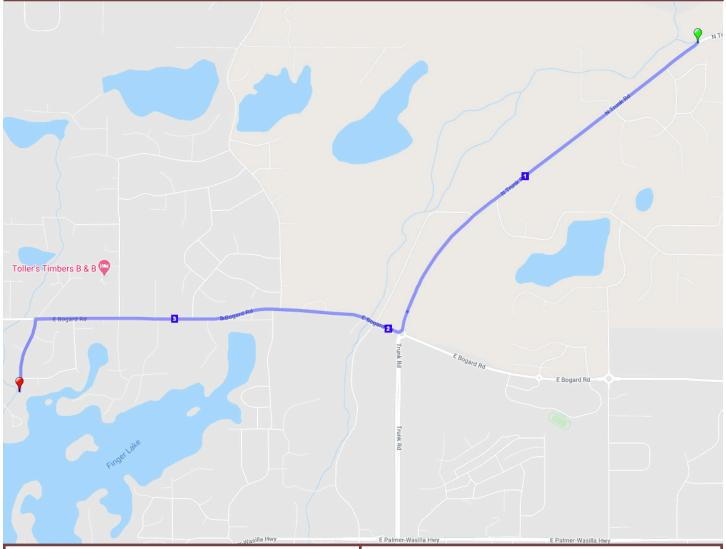
EXCHANGE NOTES:

ELEVATION:

-52.4

Palmer Elk's Lodge, 2600 N Barry's Resort Dr, Wasilla, AK 99645

RATING:



Runner Notes

Mile 1.9 - Cross Traffic Circle and Right onto Bogard Road left shoulder (eastbound lane).

Mile 3.65 - Left on Barry's Resort Drive

Leg 6— Costume Contest

DISTANCE: 2.88

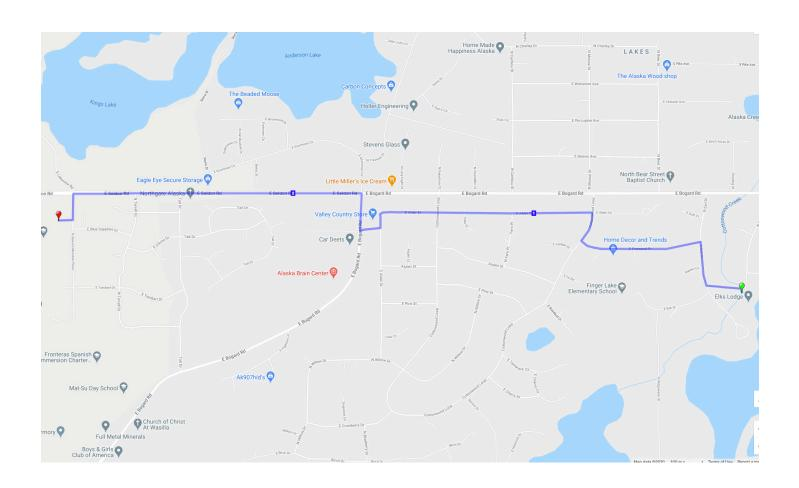
EXCHANGE NOTES:

ELEVATION:

57.2

Teeland Middle School - 2788 N Seward Meridian Parkway, Wasilla, AK

RATING:



Runner Notes

The shortest leg, get your fashion statement ready!

Mile 0 - Follow trail across Cottonwood Creek

Mile 0.1 - Right on Earl Dr

Mile 0.3 - Left on Fireweed Dr

Mile 0.7 - Right on Cottonwood Loop

Mile 0.5 - Left on Alder Dr

Mile 1.25 - Right on Stoney Hollow Dr

Mile 1.3 - Right on Bogard Rd

Mile 1.45 - Left at Traffic Circle onto Seldon

Mile 2.45 - Left on Seward Meridian Parkway

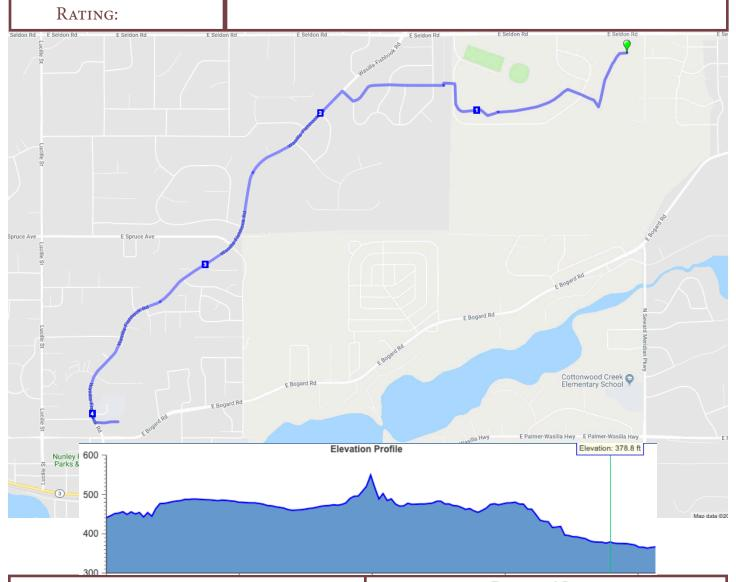
Driver Notes

Depart Elks Lodge, Left on Bogard

Leg 7— Wasilla

Distance: 4.15 Exchange Notes:

ELEVATION: -89.4 Good Shepherd Lutheran Church, 501 E Bogard Rd, Wasilla, AK



RUNNER NOTES

Follow Path around backside of Teeland Middle School

Mile 0.3 - Right at trail jct, follow trail through Woodfield Park Neighborhood

Mile 1.3 - Exit trail onto Porcupine Trail (street) Mile 1.75 - Right onto Village Loop

Mile 1.8 - Left onto path along Wasilla-Fishhook Rd Mile 4.1 -Left On Bike Path

Driver Notes

Depart Teeland Middle School

Left on Seward Meridian Parkway

Left on Seldon

Left on Wasilla-Fishhook Rd

Left on Bogard Rd.

Leg 8— Palmer Wasilla

DISTANCE: 3.55

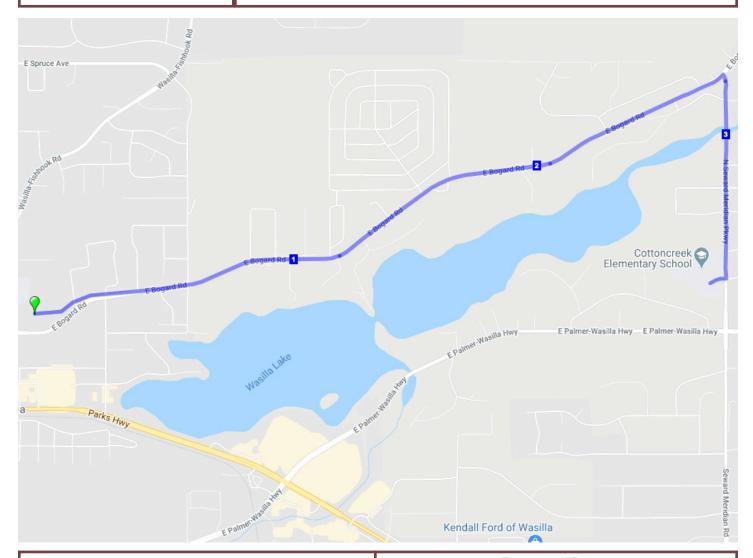
EXCHANGE NOTES:

ELEVATION:

33

Cottonwood Elementary, 800 N Seward Meridian Pkwy, Wasilla, AK 99654

RATING:



Runner Notes

Mile 0.6: Path ends at Peck St, run on shoulder.

Mile 2.75: Right to cross Bogard Rd AT LIGHT, run on right shoulder

Driver Notes

Left on Bogard Rd

Right on Seward Meridian Pkwy,

Exchange on Right

Leg 9— Wasilla Creek

DISTANCE: 5.50

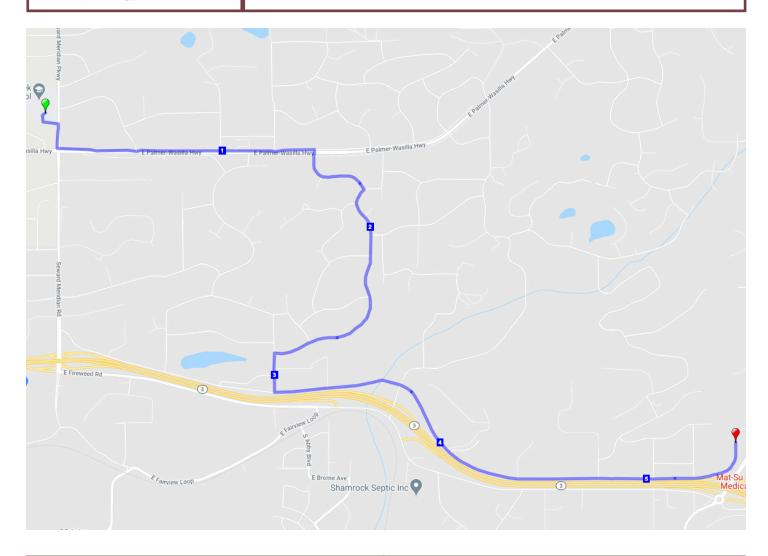
EXCHANGE NOTES:

ELEVATION:

-207.6

Trunk Road Park & Ride (Trunk Road & Blue Lupine Dr)

RATING:



Runner Notes

- 0.1 Miles Right on Seward Meridian
- 0.3 Miles Left & Cross at Palmer-Wasilla
- 1.4 Miles Right & Cross at Shennum Dr
- 1.8 Miles Right on Serrano
- 2.9 Miles Left on Hay St
- 3.1 Miles Left on Blue Lupine Dr pathway

LEG 10— TRUNK ROAD

DISTANCE: 4.48

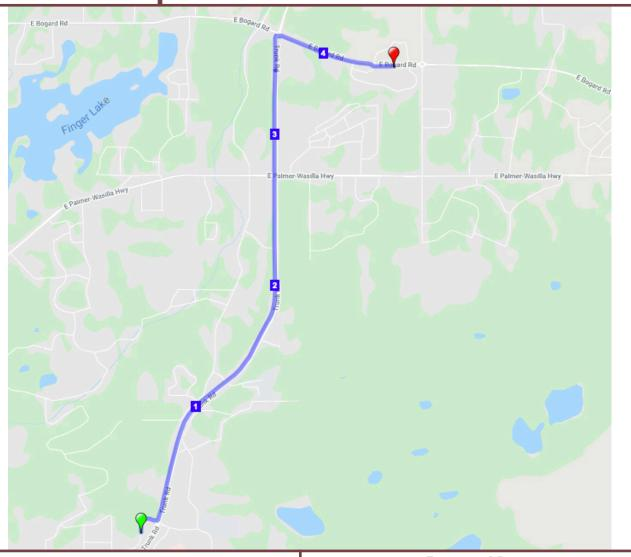
EXCHANGE NOTES:

ELEVATION:

229.3

Colony High School - 9550 E Bogard Rd, Palmer, AK

RATING:



Runner Notes

Mile 0.2 - Left at Trunk Rd (pathway)

Mile 3.65 - Right at Bogard Rd (pathway)

DRIVER NOTES

Leg 11 — Matanuska River

4.93 DISTANCE:

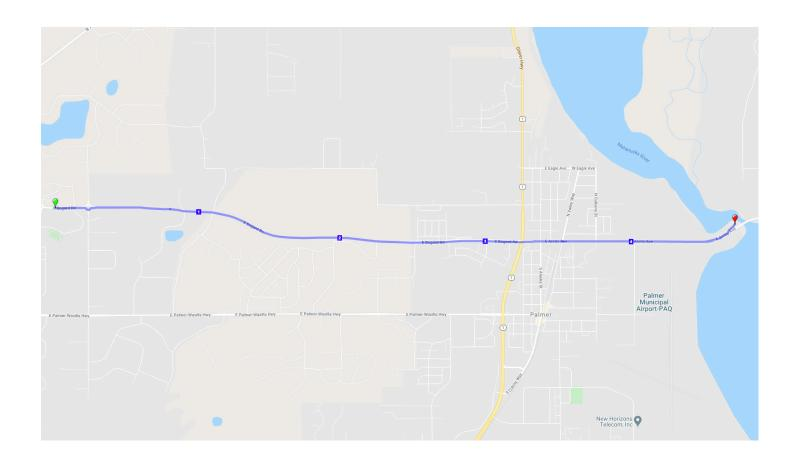
EXCHANGE NOTES:

ELEVATION:

N/A

Matanuska River Access - Milepost 16.5 Old Glenn Highway, Palmer, AK. parking lot just across the bridge on the right.

RATING:



Ţ	\mathbf{Q}_1	rτ	NT:	INE	TC 1	D	NT	OTES	
Г	N.	U.	N	IN	H.I	Κ.	IN	()	1 E.S

Follow path along Bogard

Mile 3.25 - Cross Glenn Hwy, road becomes Arctic Ave

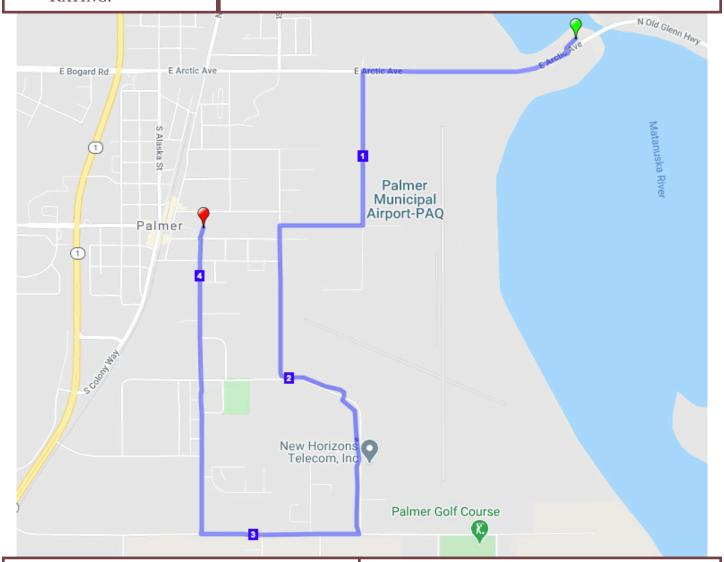
Mile 4.65 - Follow path under Arctic Ave and across old Matanuska Bridge

Leg 12—Palmer

DISTANCE: 3.55 EXCHANGE NOTES:

ELEVATION: N/A Finish at AleHouse.

RATING:



Runner Notes

Return down path across river

Mile 0.9 - Left on Airport Rd

Mile 1.7 - Left on Gulkana St

Mile 1.85 - Follow road onto access trail

2.15 miles - Right on Outer Springer Loop (rightside shoulder)

3.15 miles - Cross and Right on Chugach St

Driver Notes

You can follow runner for most of this leg. From Gulkana, turn right on Fireweed Ave, Left on Chugach St, and left on Outer Springer Loop.